CH2MHILL.

Practical Systems Modelling Approach for Effective IWRM Planning and Implementation



Tuck Wai Lee – CH2M HILL



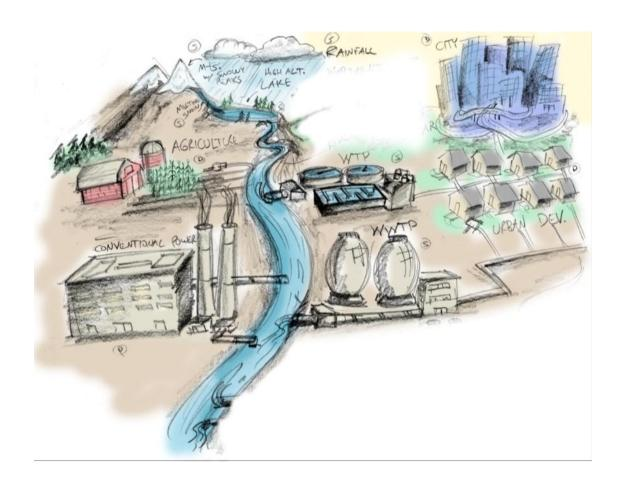
Day 1 – Key Takeaways

- Trust in data quality
- Visualization & stakeholders
- A lot of advances in national level efforts very large scale, global / regional impacts

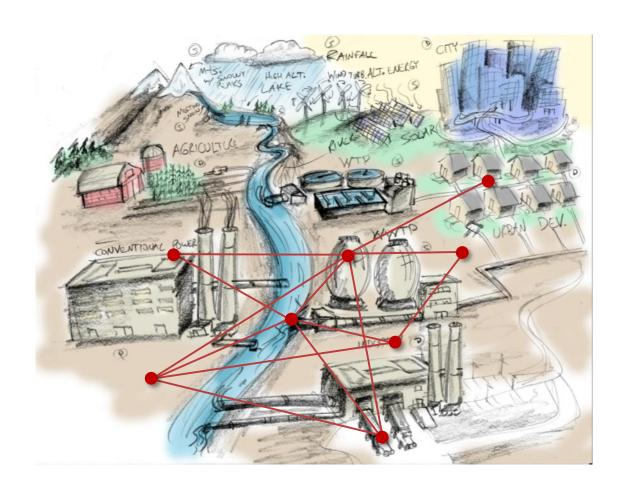
All above are critical for IWRM of large scale planning efforts & operations...

Immediate needs at city level planning & implementation.


As we've built our communities, we've managed resources to meet individual needs as they've evolved over time.



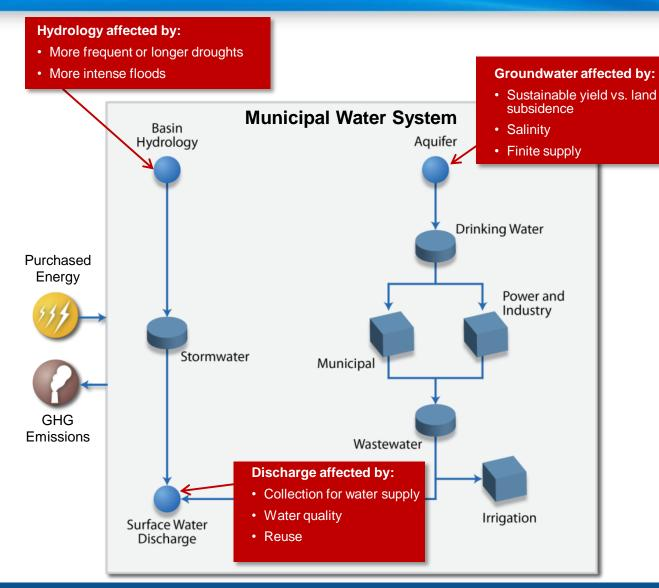
Today, these individual parts now interact within a complex, interdependent system



With systems thinking, we can understand how to balance supplies with demands and optimize how we manage resources



How do we get started with systems thinking?



- What are your goals and risks?
- What resources address these challenges?
- How is the system currently managed?
- What are the constraints?
- What alternatives exist?

Systems thinking improves performance of resource managers

- Systems thinking seeks to understand interdependencies of the systems we manage
- Transparent, defensible, and consider many solutions.
- Optimize decisions...to improve business performance.
- Plan for the future to mitigate risks of a changing world.
- Improve performance, work more efficiently, and value assets fairly to reduce costs.
- Steward resources responsibly
- Integrate systems using economics, market forces, decision science, and state-of-the-art engineering and science

Managing resource systems occurs at all stages of the infrastructure cycle

Vision

Б . .

Program

Data gathering

System Definition

- Scientific research
- Policy development

- Revenue strategy
- Political strategy
- Public relations
- Credible experts
- Partnership negotiations

Planning

- System modeling
- Risk assessment
- Scenario planning
- Resource economics
- Decision science

Projects

Environmental permitting

- Engineering & Design
- Construction delivery
- Commissioning

Operation

- Optimization
- Monitoring
- Adaptive management



Modeling Approach / Needs are similar

- Review input data prior to inclusion in models (GIS, surveys, time series)
- Build models to represent performance of the system considered
- Run simulations that link together multiple models or run multiple scenarios to analyse different events or development options
- Review model results on maps and charts (time series and long/cross sections)
- Post process model outputs to produce useful data for dissemination to stakeholders

Key Elements for Practical Systems Modelling for IWRM Planning and Implementation

Understanding of System

Data Availability & Quality

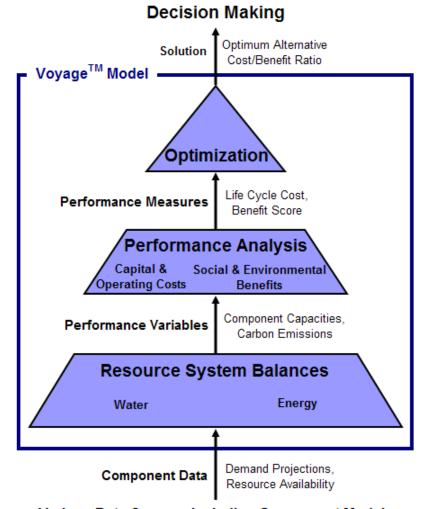
Multi-Criteria
Decision
Framework

Screening Level
Assessment

Integrated & Dynamic Systems Modeling Tool

1. Data Availability & Quality

- **Existing Information**
 - Master Plans
 - Existing infrastructure & conditions
- Operating data
 - Projections
 - Population
 - Demands
- Component Model Outputs
 - External model packages
 - Spreadsheets

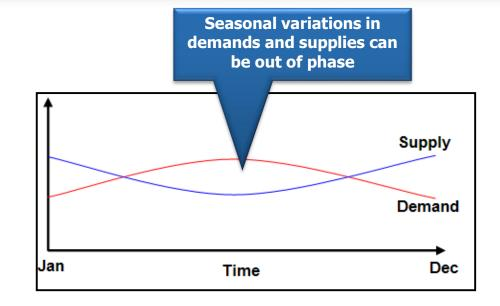


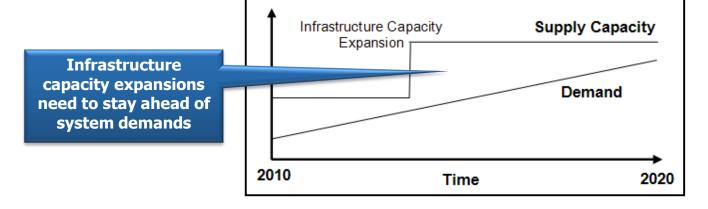
Various Data Sources Including Component Models

1. Data Availability & Quality

Dynamic System Simulation

- Time dependent variables
 - Rainfall data
 - Availability of supply capacity
 - Demands in seasonal variations
 - Long term population growth
 - Conservation measures

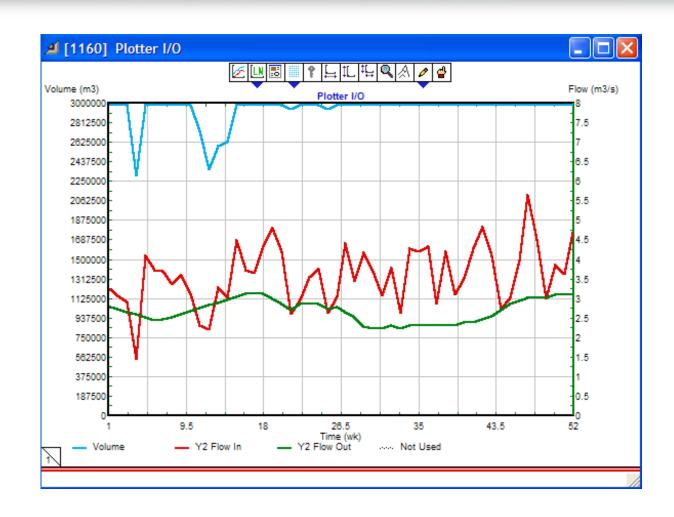




1. Data Availability & Quality

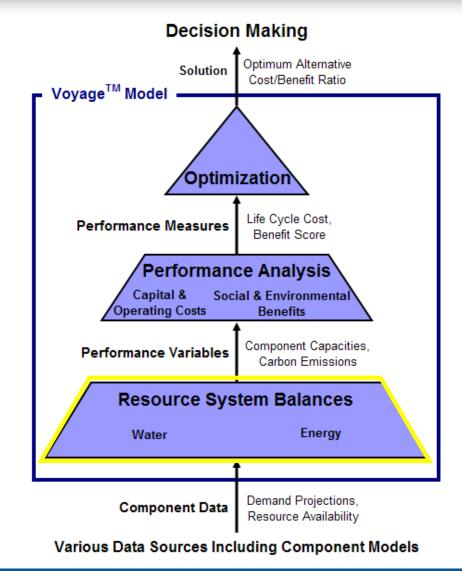
Analysis of "what if" Scenarios

- Varying demands
 - Changes in population
 - Changes in usage behavior
 - Changes in land use
- Varying supplies
 - Water quality
 - Weather patterns
 - Changes in water supply sources
- Varying costs & revenues
 - Alternative technologies
 - Infrastructure requirements
 - Rate changes



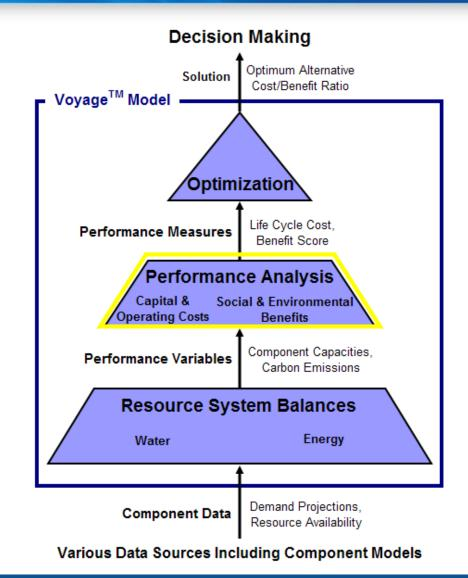
2. Understanding of System

- Integrated System Components & Interactions
 - System Components
 - Demands
 - Supplies
 - Treatment
 - Reuse
 - Storage
 - Transmission
- Accounts for potential positive and negative synergies
- Identify alternatives that make sense to be implemented first



3. Multi-Criteria Decision Framework

- System economics
 - CAPEX, OPEX
 - Life Cycle Cost
- Environmental criteria
 - Liquid, gas, and solids releases
 - Ecological impacts
- Social criteria
 - Public health protection
 - Political imperatives
- Technical criteria can be included to consider implementation aspects
- Define goals and planning principles early; helps to direct data collection effort



Jnderstanding of System Data Availability & Quality

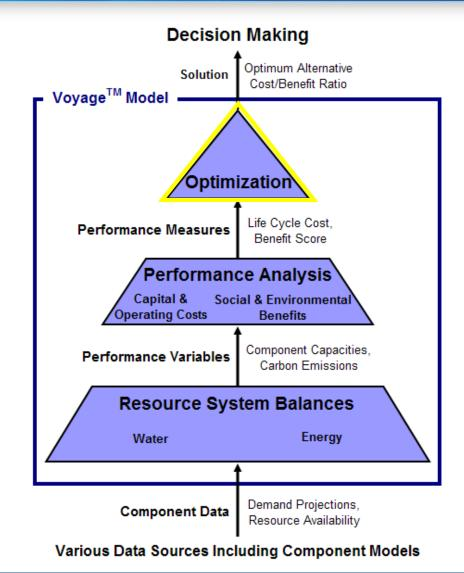
Multi-Criteria Decision Framework

Screening Level
Assessment

& Dynamic Systems Modeling Tool

4. Screening Level Assessment

- Identify solutions with "fatal flaws" early in the process
 - More focused data collection efforts.
- Characterization of alternatives in terms of the parameters that are important to stakeholders' planning principles
 - Facilitates process of developing solution portfolios
- Evaluate large number of alternatives
 - Optimize multiple parameters simultaneously
 - Find the best combination of decisions
 - Advanced optimization algorithms possible



Understanding of System

ta Availability & Quality

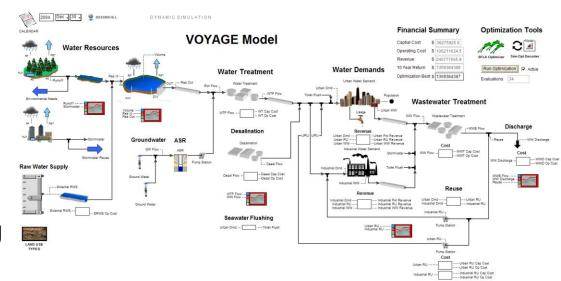
Multi-Criteria
Decision
Framework

Screening Level
Assessment

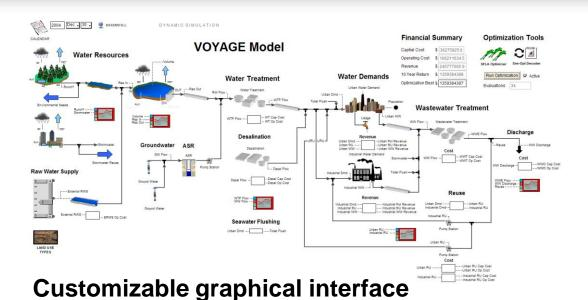
Integrated & Dynamic Systems Modeling Tool

5. Integrated & Dynamic Systems Modeling Tool

- Integrated: Systems interactions for collaborative planning
 - All water cycle components: demands, supplies, storage, recycles
 - Accounts for project complexities, e.g. positive or negative synergies, implementation priorities
 - Cost and energy considered together with water balance
- Dynamic: Large Scale Planning Tool
 - Time steps: Monthly, Weekly, depends on modeling objectives
 - Allows for seasonality impacts on demand & supply
 - Multiple year simulation runs
 - Capital works planning over different phases of development

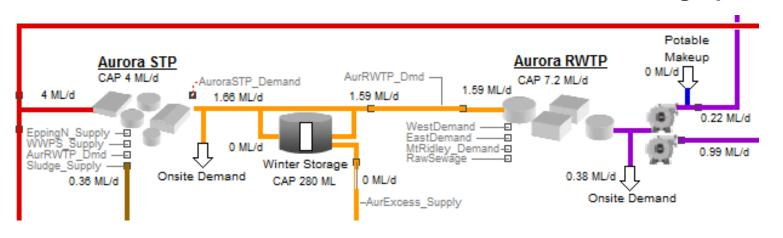


High level communication tool with a graphic interface that provides quicker understanding and processing of key information by stakeholders, leading to decision making.





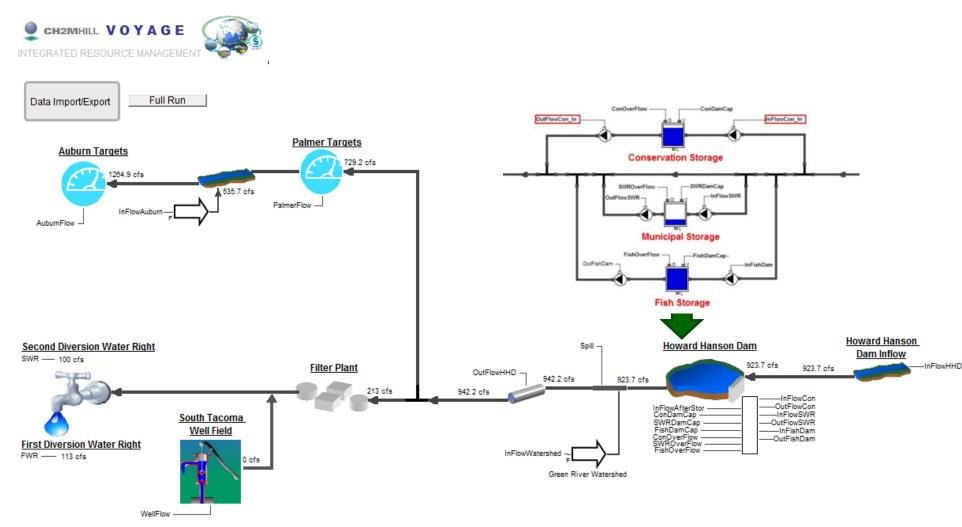
Geographic visualization in Google Earth™



Animation Capabilities

System Operations – US example

- Municipal storage
- Conservation storage
- Fish storage
- External reservoirs

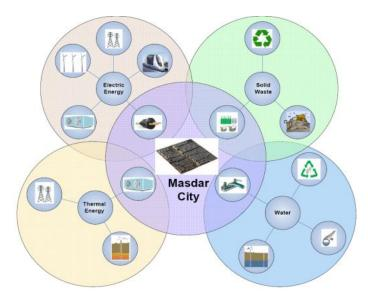


Project Results – US example

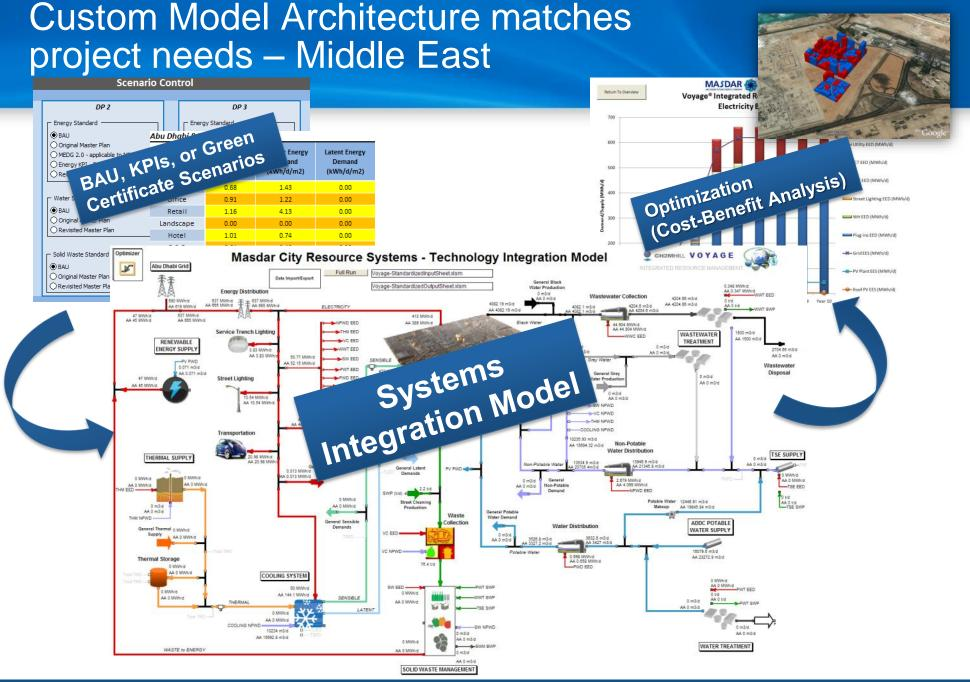
- Increased the risk-adjusted calculated average summertime yield by 20 percent
- Capacity to adaptively manage complex operating rules and optimize yield at varied time frames year-to-year
- City water can create strategies that minimize impacts in the future from climate variability and trend changes

City planners adopt high-level systems integration model – Middle East

- Integrate resource balances (water, energy, waste) for the City for infrastructure and buildings
- Account for the interdependencies of resources energy systems that use water, building standards that affect energy use, infrastructure performance and carbon footprint, etc.
- Aid in decision-support, both in development planning and monitoring results







Summary

- Practical approach to IWRM is needed for detailed planning and implementation work
- Systems thinking & results
- Tool to engage partners for collaboration & decision making
- Ultimate goal is to deliver implementable results on the ground...
- Access to / Integration of infrastructure, environment, risk management, and programme delivery specialists

CH2MHILL.

Thank You

